MARCH 5, 2024

HOW TO USE THE NEWLY **ENHANCED NATIONAL ECONOMIC RESILIENCE DATA EXPLORER (NERDE)**



HOSTED BY ARGONNE NATIONAL LABORATORY & THE U.S. ECONOMIC DEVELOPMENT ADMINISTRATION







AGENDA

OPENING REMARKS

Ilana Valinsky, EDA

A LOOK BEHIND NERRC

lain Hyde, Argonne

WHAT'S NEW WITH NERDE

Alison Turner, Argonne

TECHNICAL DEMONSTRATION

Carmella Burdi, Argonne

USE CASES Alison Turner, Argonne

QUESTIONS



OPENING REMARKS Ilana Valinsky, EDA





A LOOK BEHIND NERRC lain Hyde, Argonne





NATIONAL ECONOMIC RESEARCH & RESILIENCE CENTER (NERRC)

About Us

We provide innovative and transparent economic data access, research, and analysis to support and strengthen economic development and resilience in communities across the nation.



Find us at: <u>https://www.anl.gov/dis/national-economic-research-resilience-center</u>



TOOLS AND MODELS

National Economic Resilience Data Explorer



Baseline economic context


U.S. DEPARTMENT OF ENERGY Argonne National Laboratory is a U.S. Department of Energy laboratory managed by UChicago Argonne, LLC.

Economic Development Capacity Index



Assessment of county-level capacity, strengths, and opportunities for investment

Economic Performance and Government Revenue Indices



Near-real time measures of economic activity

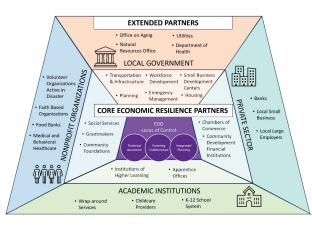


OUR RESEARCH

Quarterly Research Briefs



Equity in Economic Development



Building Resilience through Economic Development

7



Identifying Indicators of Economic Distress

WHAT'S NEW WITH NERDE Alison Turner, Argonne





UPDATES TO THE NERDE



GEOGRAPHIES



NEW DATA

COLLABORATION WITH USER ADVOCATES

UPGRADED TOOL TIPS

INCREASED





TECHNICAL DEMONSTRATION Carmella Burdi, Argonne





USE CASES Alison Turner, Argonne

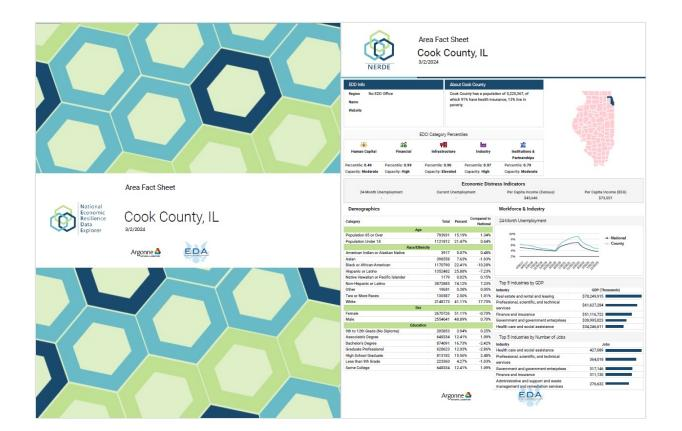




USING NERDE FOR **CEDS**

Area Fact Sheet

- Quick stats to help develop a CEDS
- Get fact sheets for your EDD through the <u>Data Explorer</u>





USING NERDE FOR **DISASTER RECOVERY**

ClimRR Clima

Risk and Resilience in NERDE

- Climate projections
- Disaster summaries
- Annual loss projections

1S n the ClimRR dataset		
y: Maximum Average Temperature 💙	Climate Projection Variable	Value
Season: Annual 🗸		gle County (IL) , Stephenson County (IL) , Whiteside County (IL)
a a r o		gie county (iL), stephenson county (iL), whiteside county (iL)
	Annual	
	Change in Days Without Precipitation	3.15 to -0.27 (Days)
	Change in Maximum Average Temperature	 +2.69 to +2.90 (Degrees F)
	Change in Minimum Average Temperature	 +3.36 to +3.62 (Degrees F)
	Autumn	
	Change in Maximum Daily Precipitation	 +0.38 to +0.55 (Inches)
	Change in Minimum Average Temperature	 +4.52 to +4.71 (Degrees F)
	Change in Fire Weather Index	 -7.72 to -6.59
	Winter	
	Change in Maximum Daily Precipitation	 +0.05 to +0.12 (inches)
	Change in Minimum Average Temperature	 +4.95 to +5.18 (Degrees F)
	Change in Fire Weather Index	 -0.05 to +0.04
	Spring	
	Change in Maximum Daily Precipitation	 +0.30 to +0.49 (inches)
	Change in Minimum Average Temperature	 +3.65 to +3.77 (Degrees F)
	Change in Fire Weather Index	 -1.66 to -1.47
	Summer	
	Change in Days with Max Heat Index Over 105	 +3.81 to +5.53
	Change in Days with Max Heat Index Over 115	 +2.10 to +3.12
	Change in Days with Max Heat Index Over 125	 +1.53 to +2.17
	Change in Days with Max Heat Index Over 95	 +8.19 to +10.51
	Change in Daily Max Heat Index	~ +4.97 to +5.46
	Change in Seasonal Max Heat Index	 +18.16 to +19.74
	Change in Maximum Daily Precipitation	 -0.40 to +0.13 (Inches)



USING NERDE FOR **GRANT APPLICATIONS**

Distress Statistics Generator

- Highlighted distress metrics
- County and Tract level information

Target Area Data Summary

You have selected:

- Cook County, Illinois (FIPS #17031)
- DeKalb County, Illinois (FIPS #17037)
- DuPage County, Illinois (FIPS #17043)
- Logan County, Illinois (FIPS #17107)

This selection is part of the following Economic Development Districts:

State

Illinois (IL)
Poix the state you with to fiber counties for

County
Select County
Poix the sourch you with to explore

Cook County, L. (FIPS: 17031)
Deflege County, L. (FIPS: 17045)
Logen County, L. (FIPS: 17107)
Deflege County, L. (FIPS: 17045)
USEW DISTRESS STATS

VIEW DISTRESS STATS

Please reach out to your EDA office to see if you are eligible through a special need or other eligible criteria. Your EDA regional offices are:

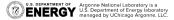
Chicago • Logan County, Illinois

Greater Peoria EDC

Logan County, Illinois

Geography	24-Month Unemployment	Per-Capita Income	Disaster in the Past 5 Years	Adjacent to Tribal Boundary
National	3.64%	\$64,143		
Cook County	4.69% 128.78% of National	\$73,557 114,68% of National	Yes	No
DeKalb County	4.47% 122.67% of National	\$51,571 80.40% of National	No	No
DuPage County	3.47% 95.27% of National	\$85,498 133.29% of National	No	No
Logan County	4.44% 121.96% of National	\$47,074 73.39% of National	Yes	No

Colors in the table indicate a gradient of distress. Highlighted values in yellow indicate communities under slight distress, light orange indicates mild distress, dark orange indicates moderate distress, and red indicates severe distress. The disaster and tribal columns are highlighted in red for communities that have experienced a disaster or are adjacent to a tribal boundary





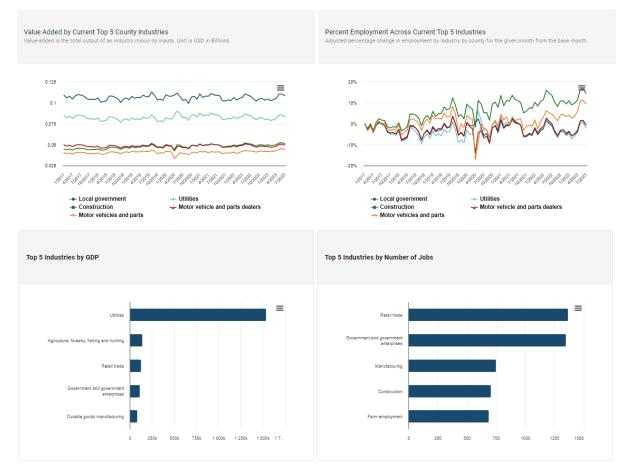
USING NERDE FOR **MARKET RESEARCH**

Local industry information

- County Economic
 Performance Indicator
- Top industry information

Workforce Information

Labor Force Participation





QUESTIONS?





THANK YOU! Contact us: nerrc@anl.gov





